

Y PWYLLGOR CYNLLUNIO PLANNING COMMITTEE

6 EBRILL 2017

6 APRIL 2017

RHANBARTH Y GORLLEWIN AREA WEST





CEISIADAU YR ARGYMHELLIR EU BOD YN CAEL EU CYMERADWYO


APPLICATIONS RECOMMENDED FOR APPROVAL



A Better Place...Environment



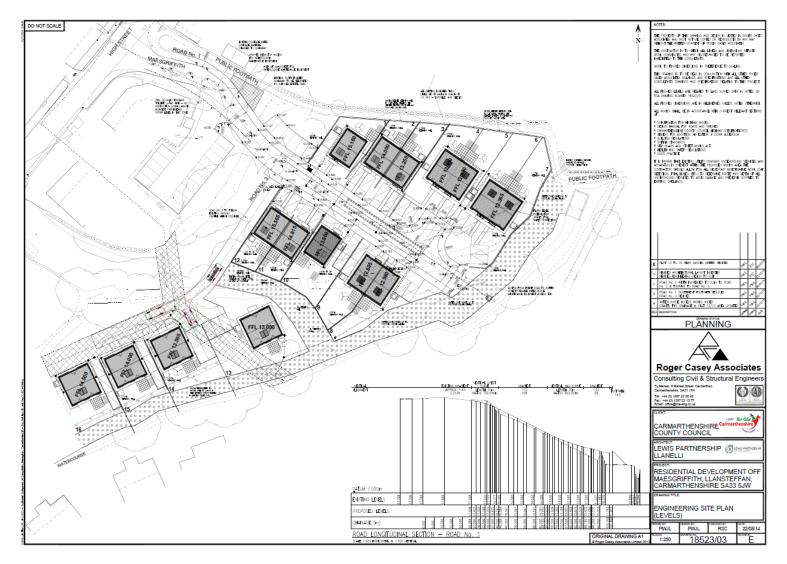
A Better Place...Environment

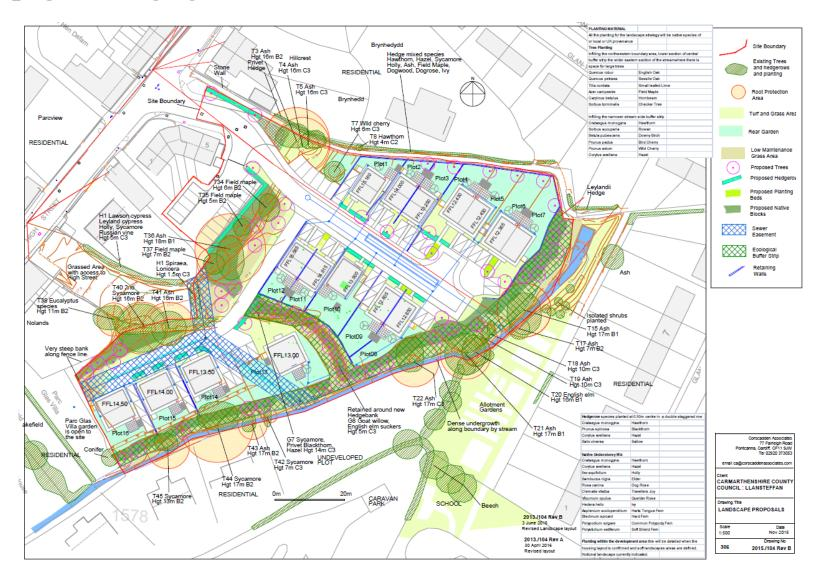


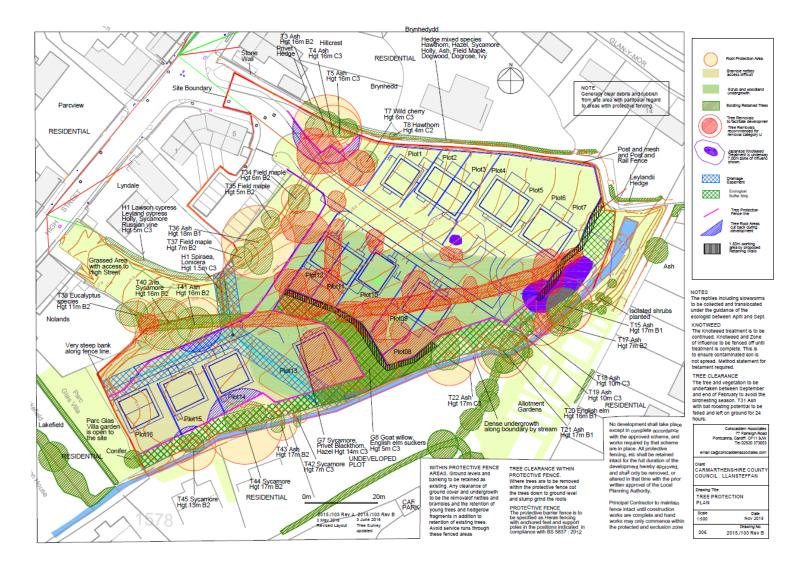


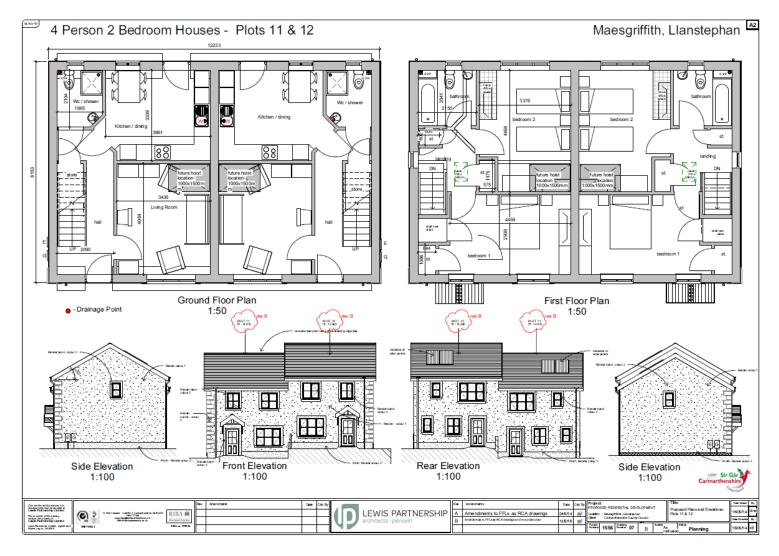




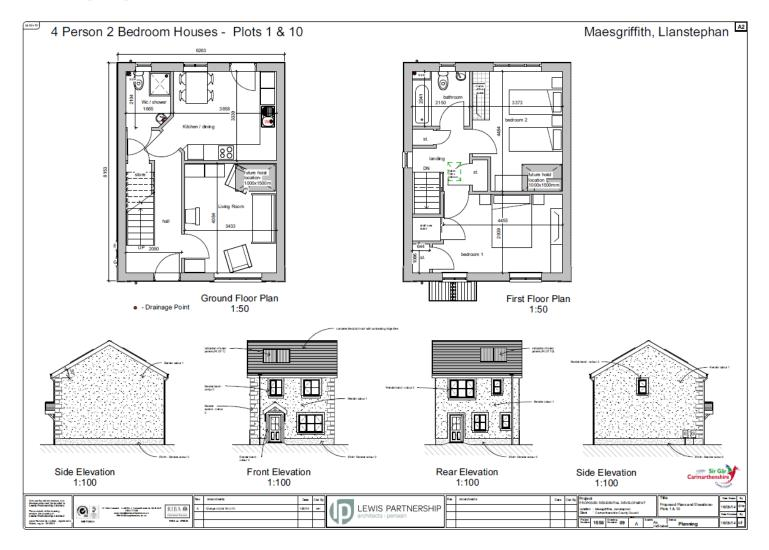


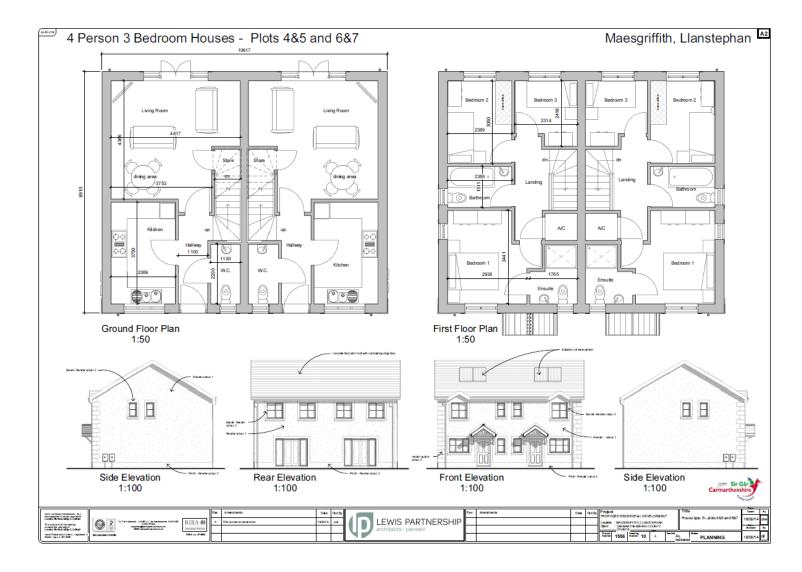































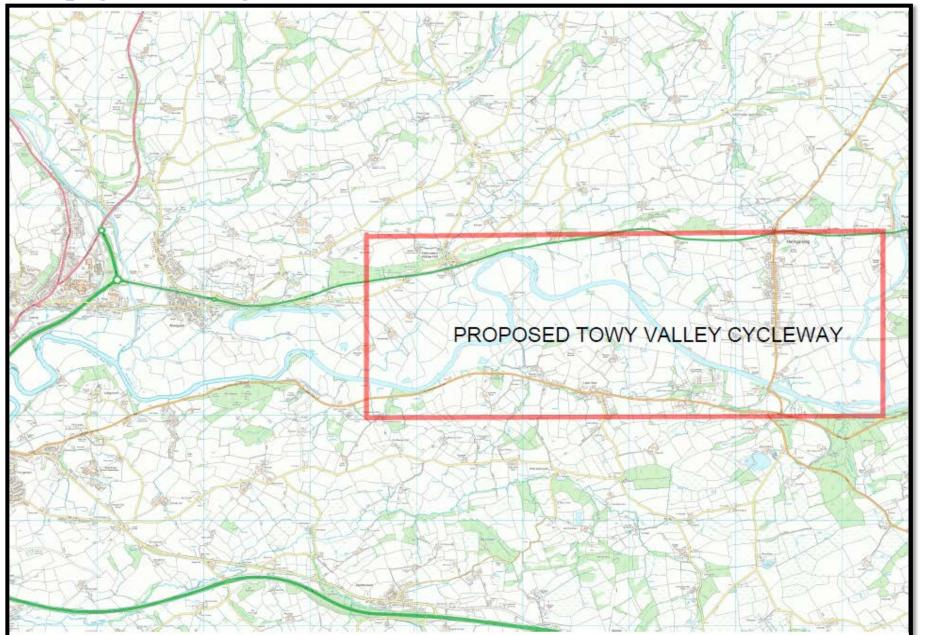




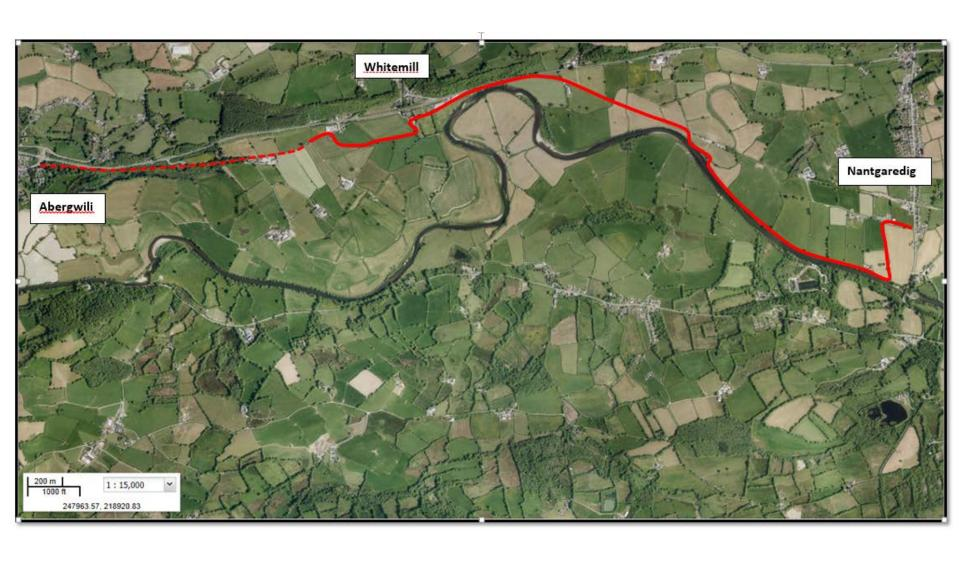


A Better Place...Environment

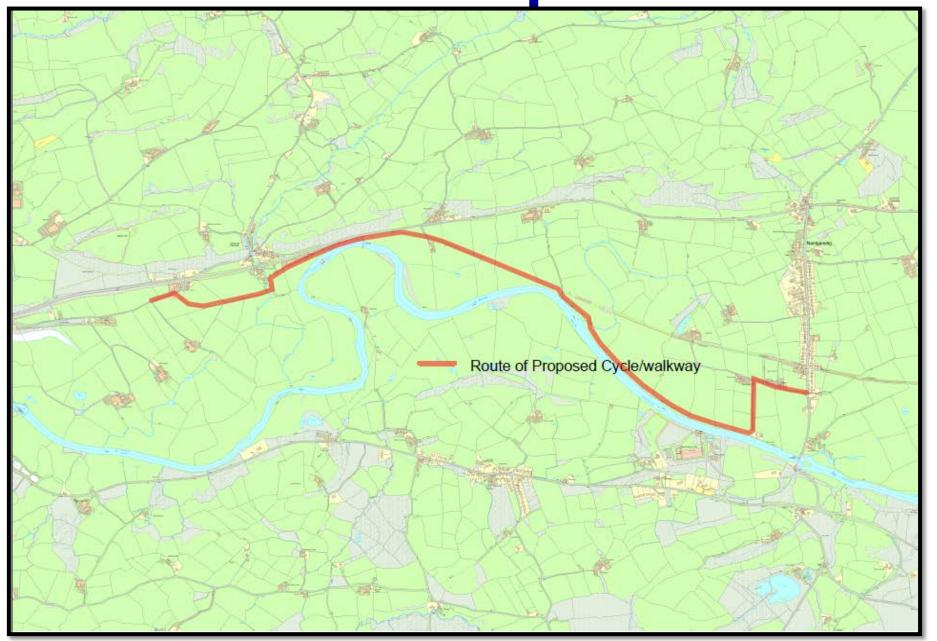
Location Plan



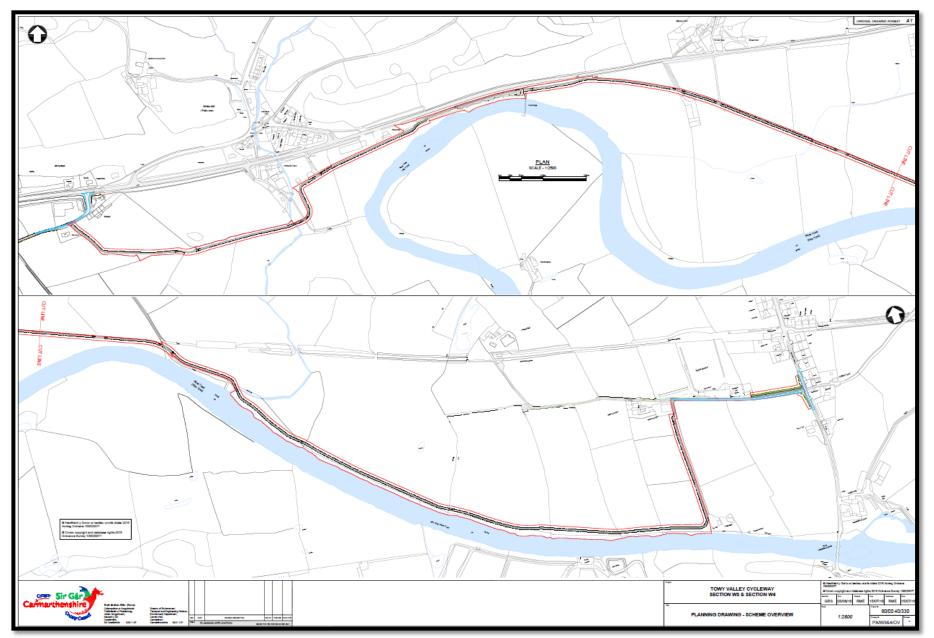
Aerial Photograph



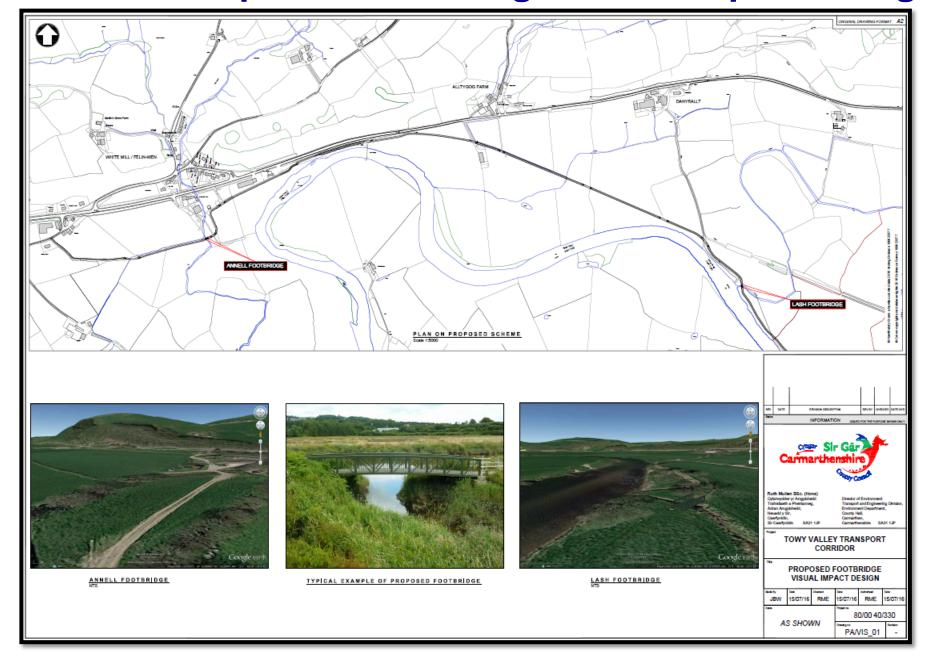
Proposed Route



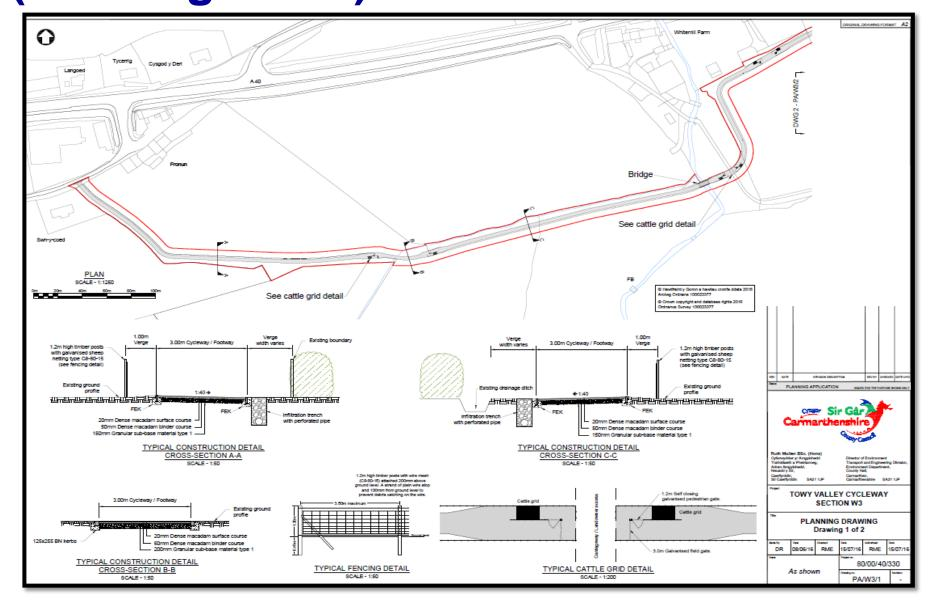
Scheme Overview



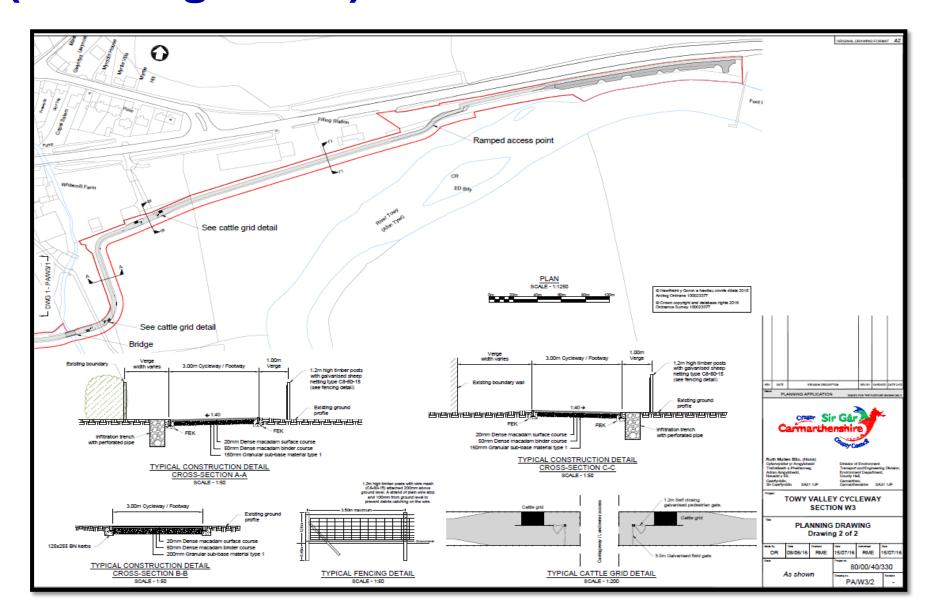
W/34225 Proposed Footbridge Visual Impact Design



W/34225 Section W3 : Proposed Plan (Drawing 1 of 2)

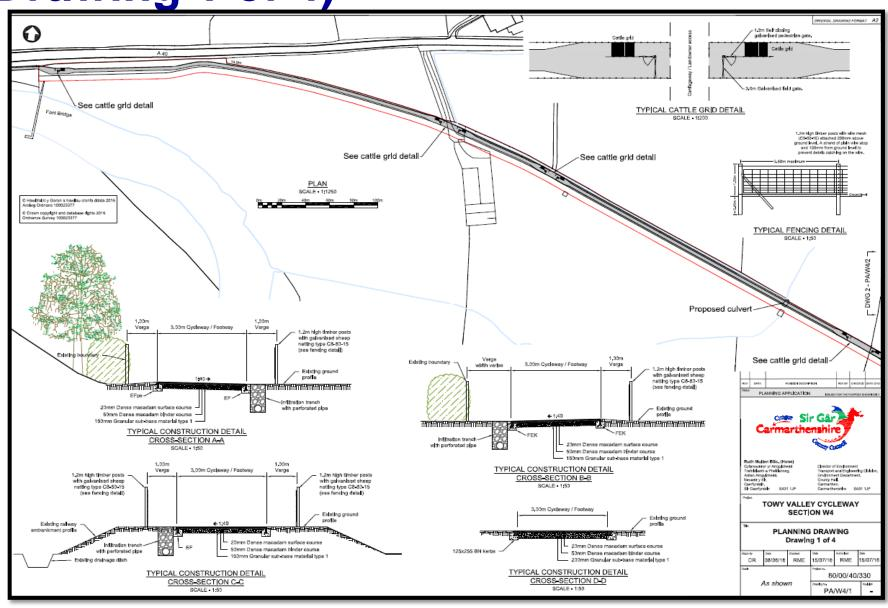


W/34225 Section W3: Proposed Plan (Drawing 2 of 2)

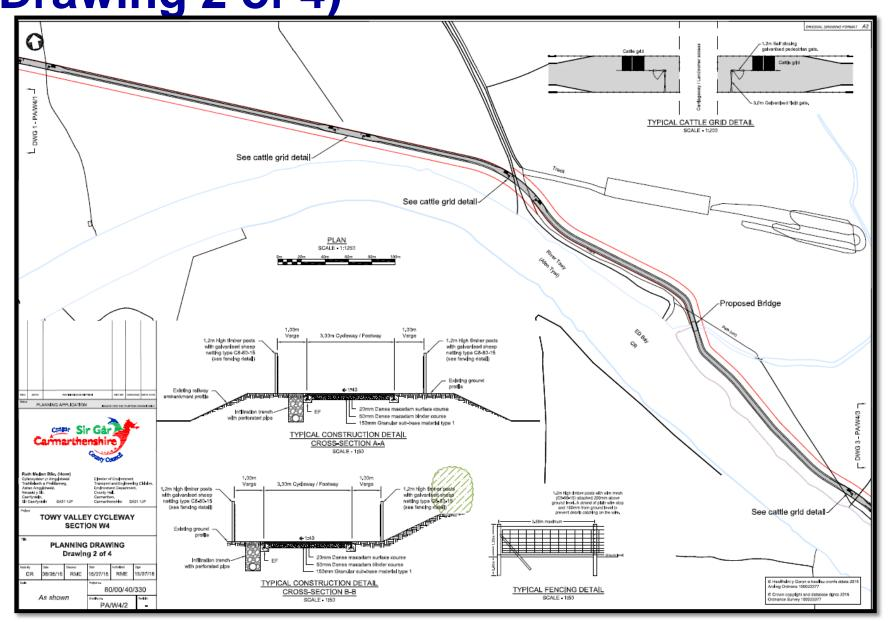


W/34225 Section W4: Proposed Plan

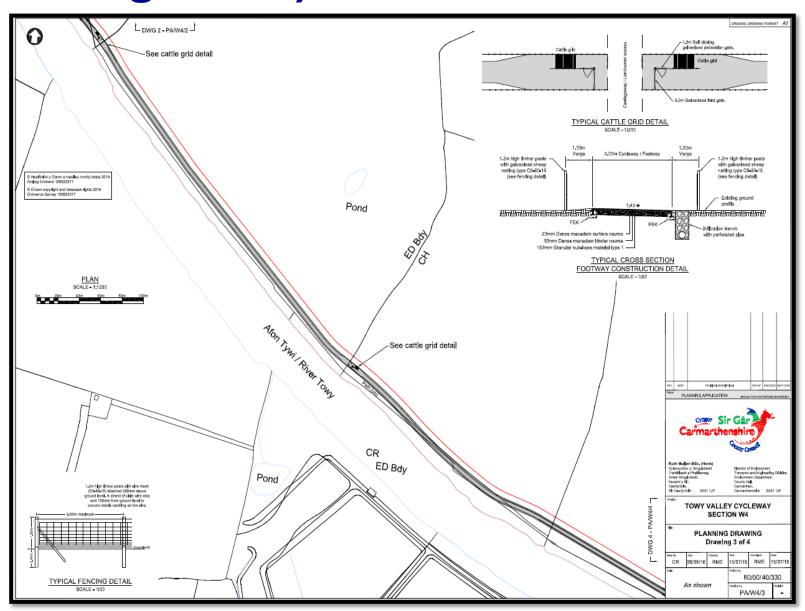
(Drawing 1 of 4)



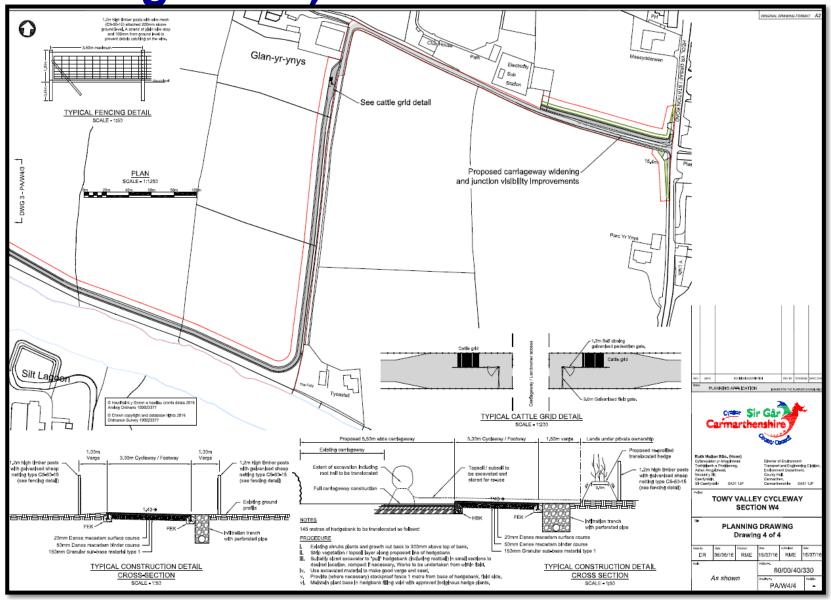
W/34225 Section W4 : Proposed Plan (Drawing 2 of 4)



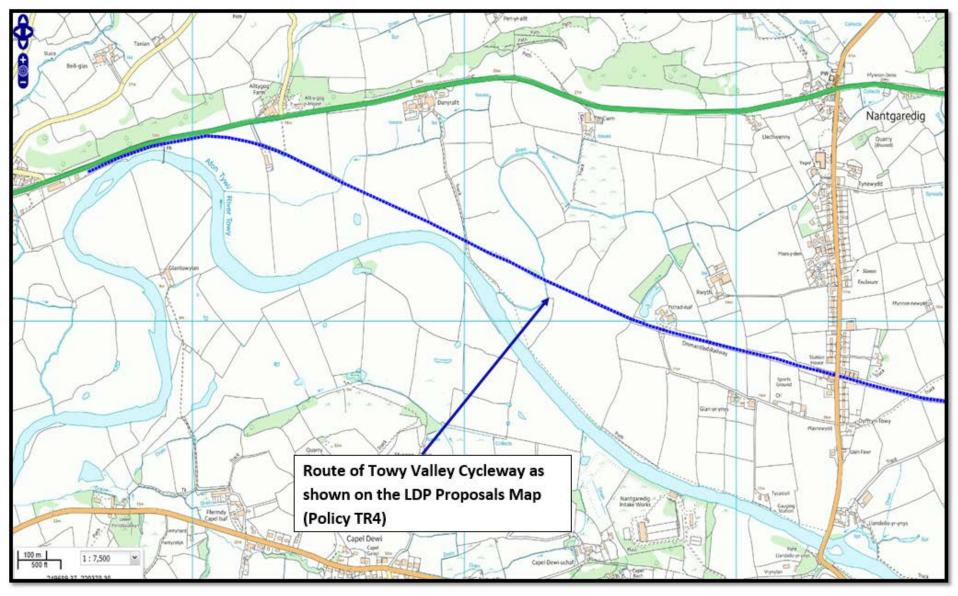
W/34225 Section W4 : Proposed Plan (Drawing 3 of 4)



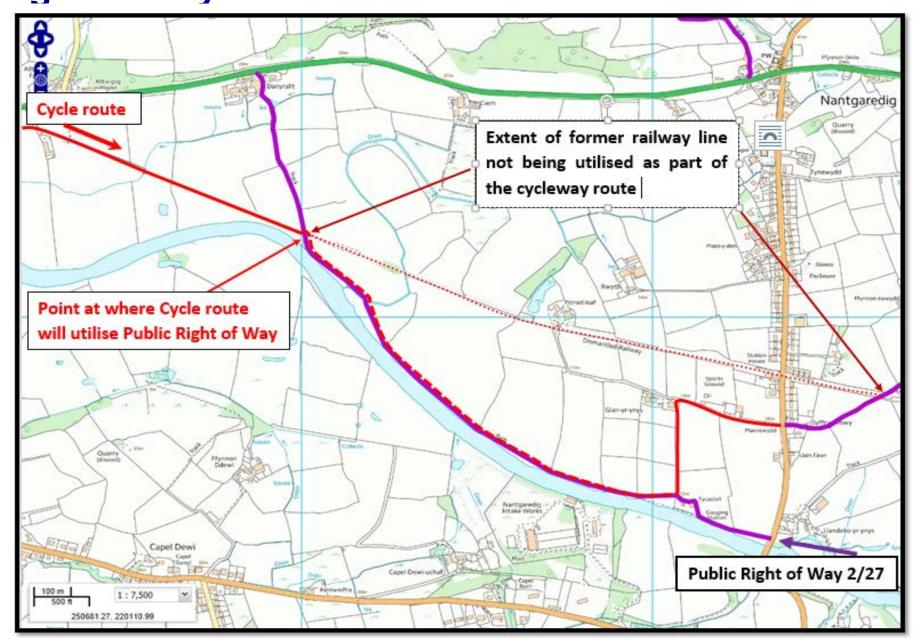
W/34225 Section W4 : Proposed Plan (Drawing 4 of 4)



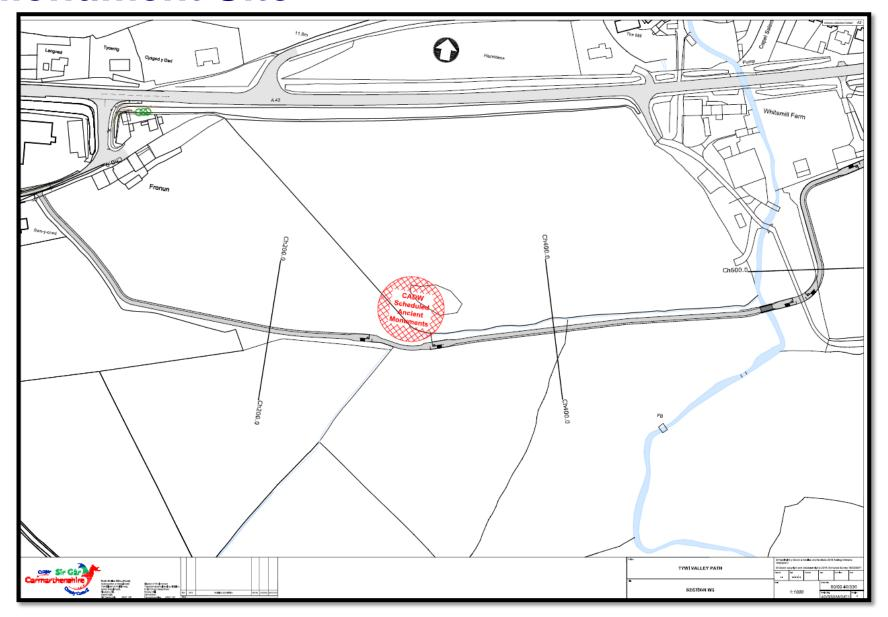
W/34225 : Route of Towy Valley Cycleway in LDP Proposals Map



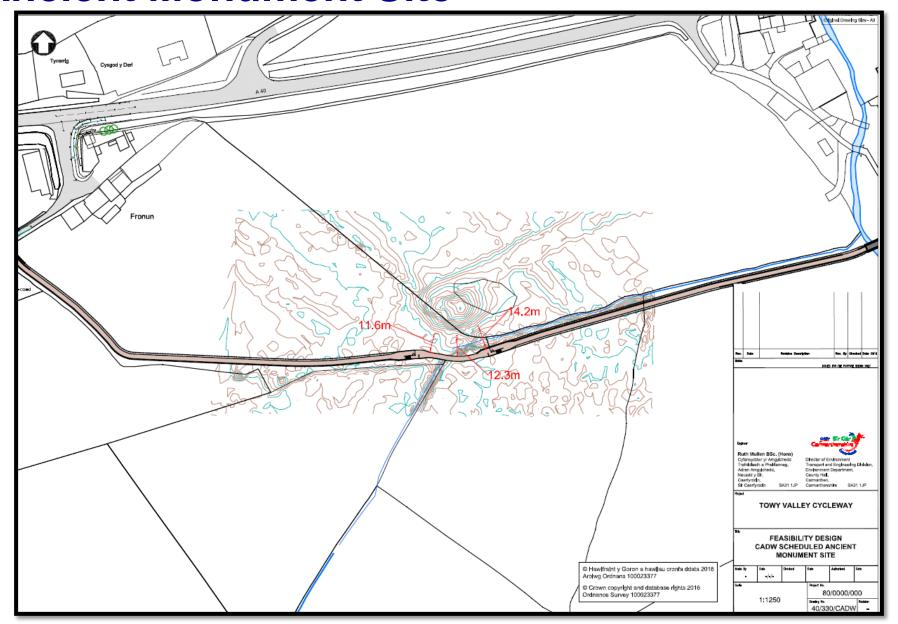
W/34225 : Route of Cycleway in relation to Public Right of Way



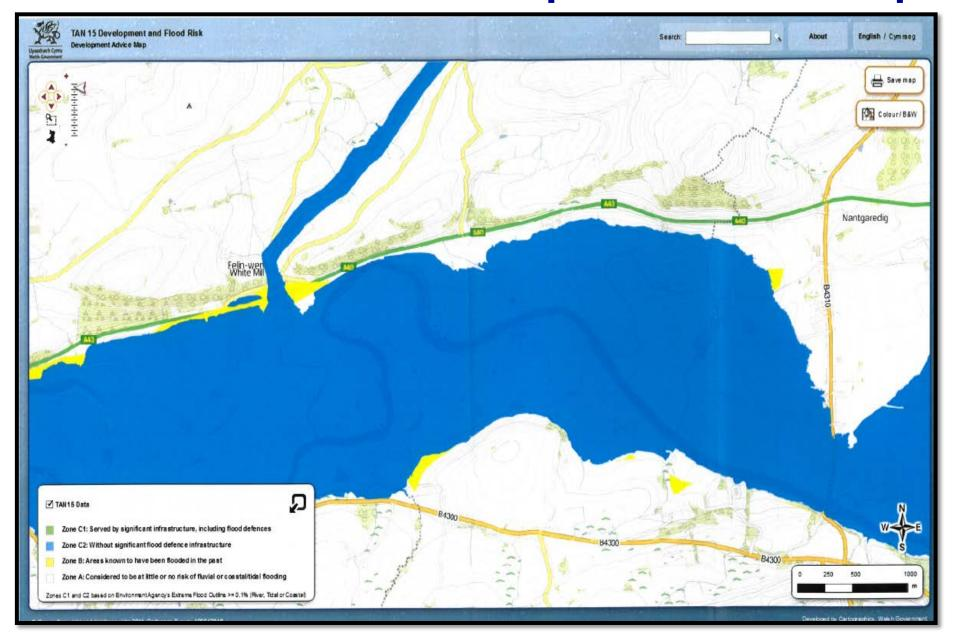
W/34225 : Location of Scheduled Ancient Monument Site



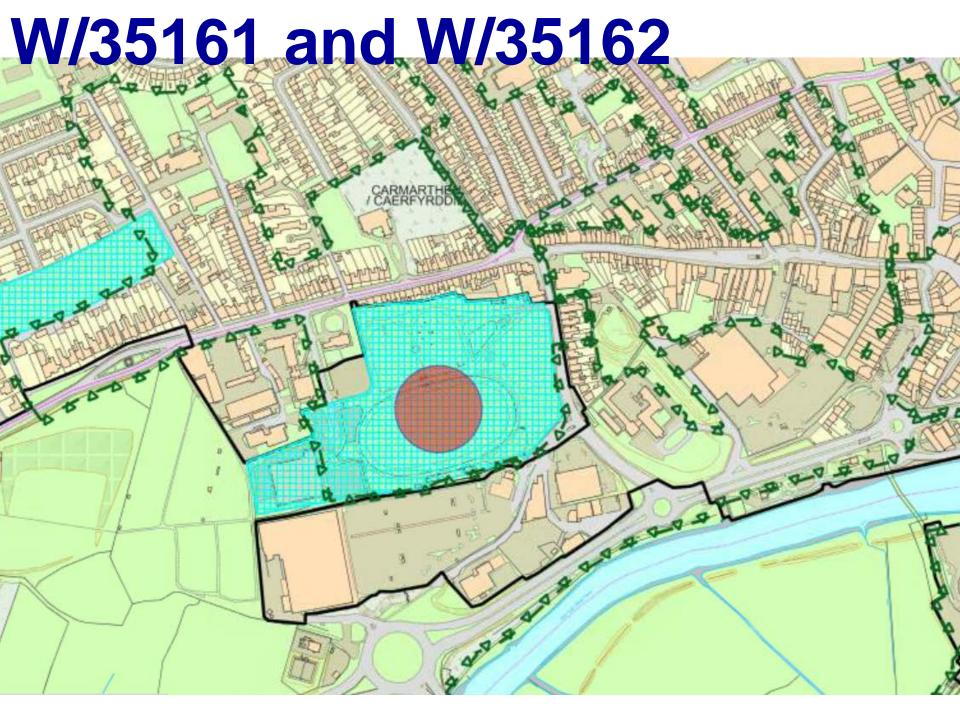
W/34225: Proximity of path to Scheduled Ancient Monument Site

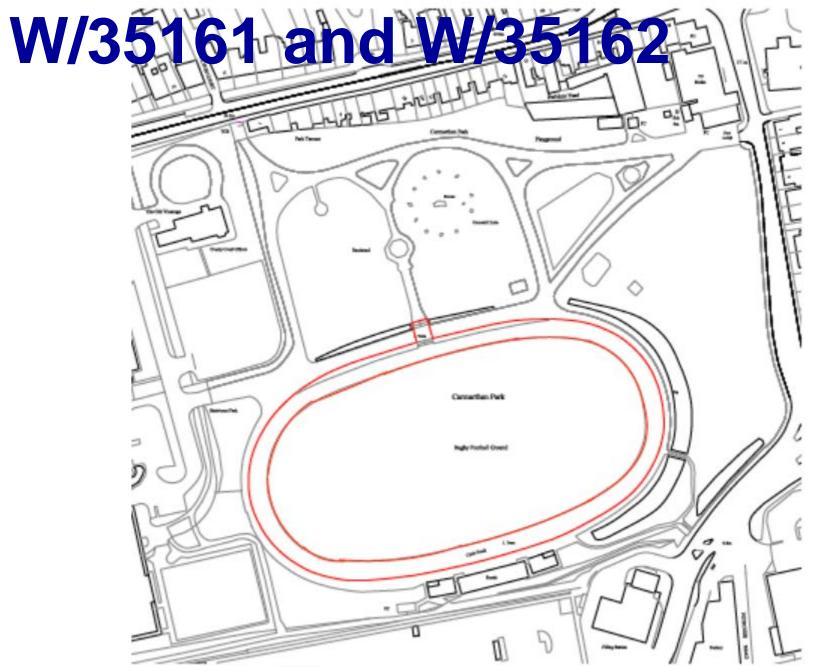


W/34225 TAN 15 - Development Advice Map



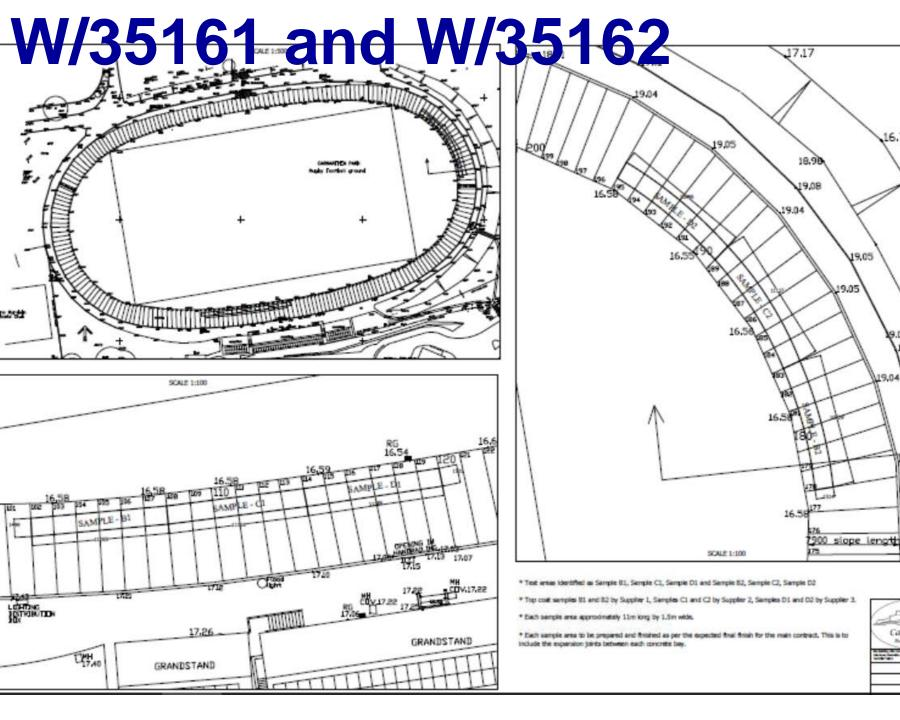






SCALE (1250)

[©] Havefright y Coron a havefleu cronfa ddata 2016 Arcling Ordnans 100023377 © Crown copyright and database rights 2016 Ordnance Survey 100023377



16.77

9.01 19.02

19.09


19.03

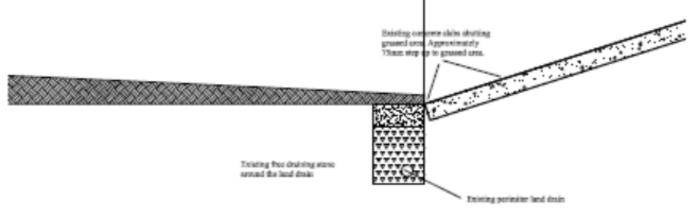
Carl Morgan

19.04

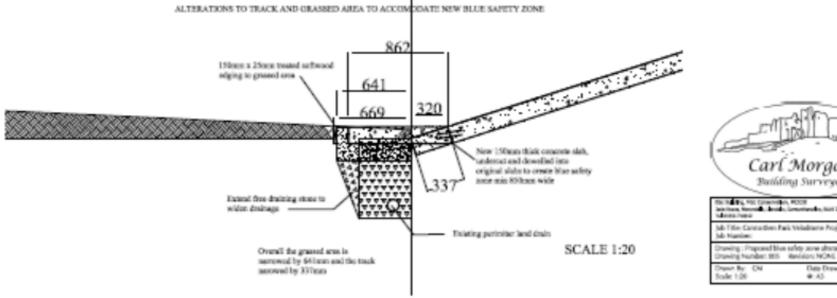
19,05

19.05





SCALE 1:20

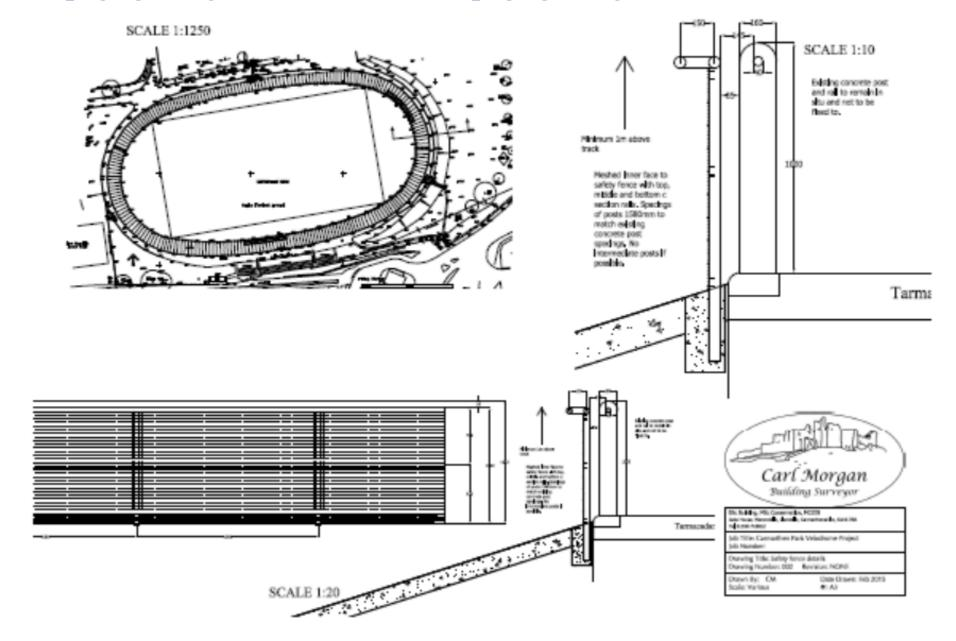


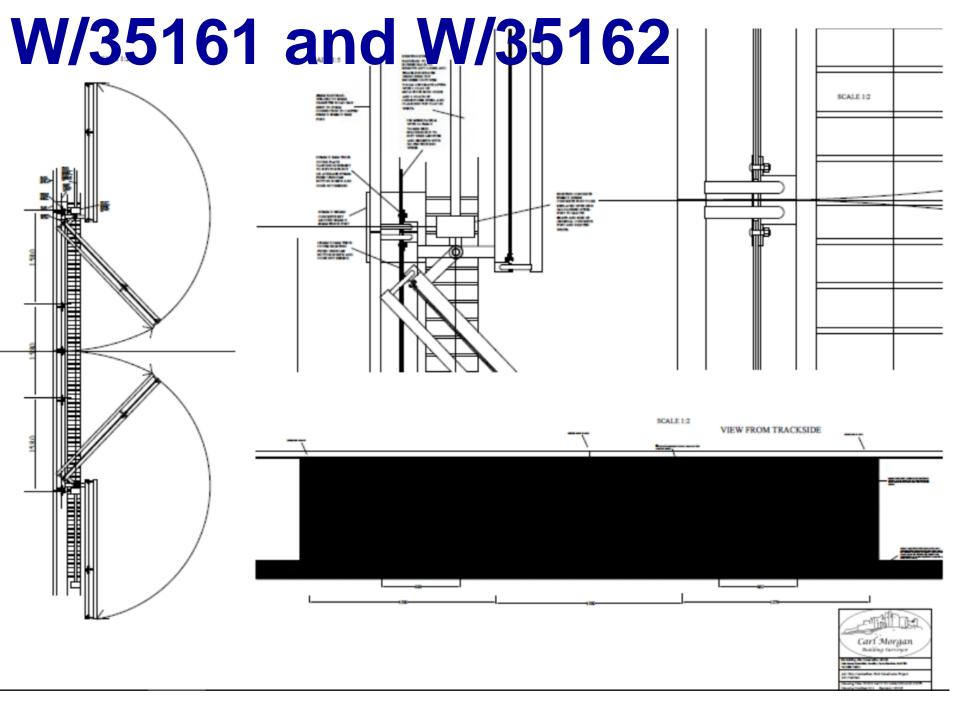


Jub Title: Cannadien Park Veladrame Project

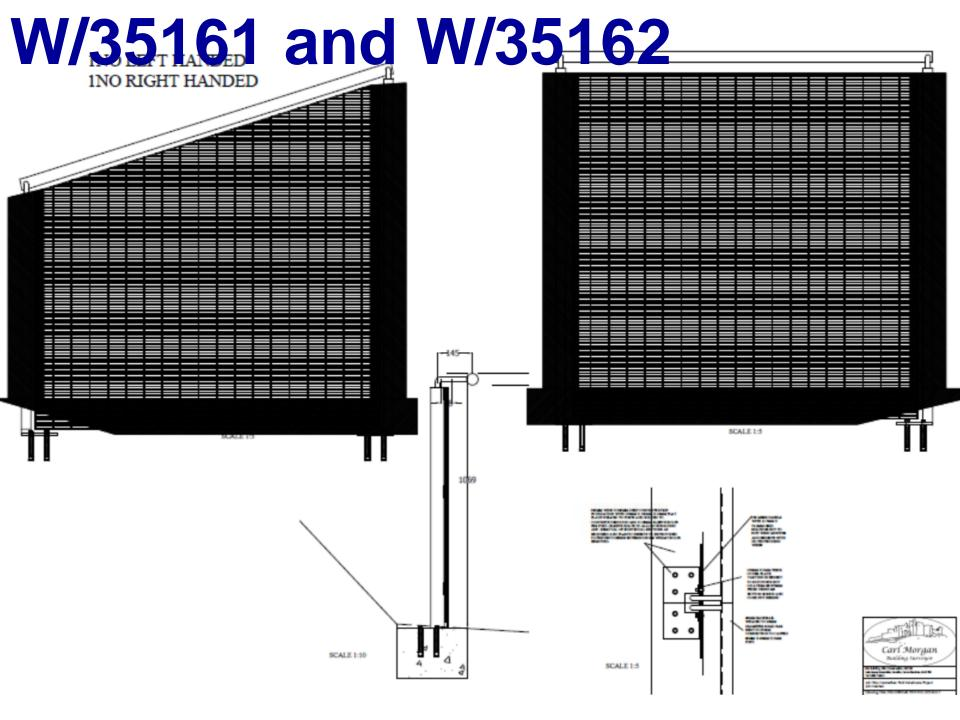
Drawing: Proposed blue safety zone alterations

Date Drawn: Signt 2015





W/35161 and W/35162 SCALE 15 SCALE 1:10 VIEW FROM OUTSIDE SCALE 1:5 SCALE 1:10 SCALE 15





W/35161 and W/35162 THE PROPERTY OF









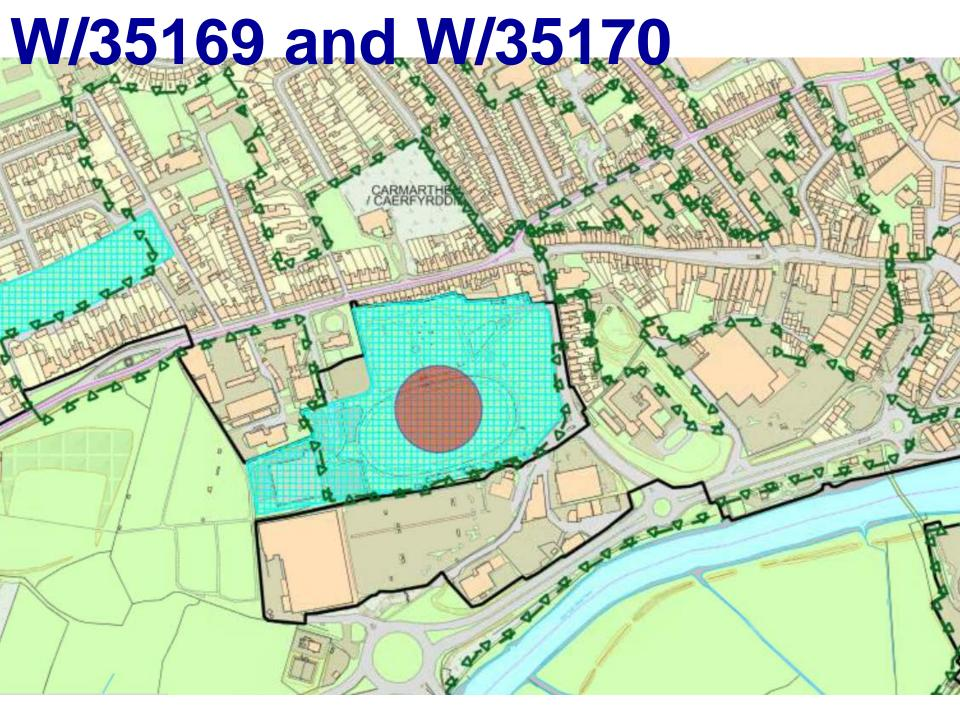


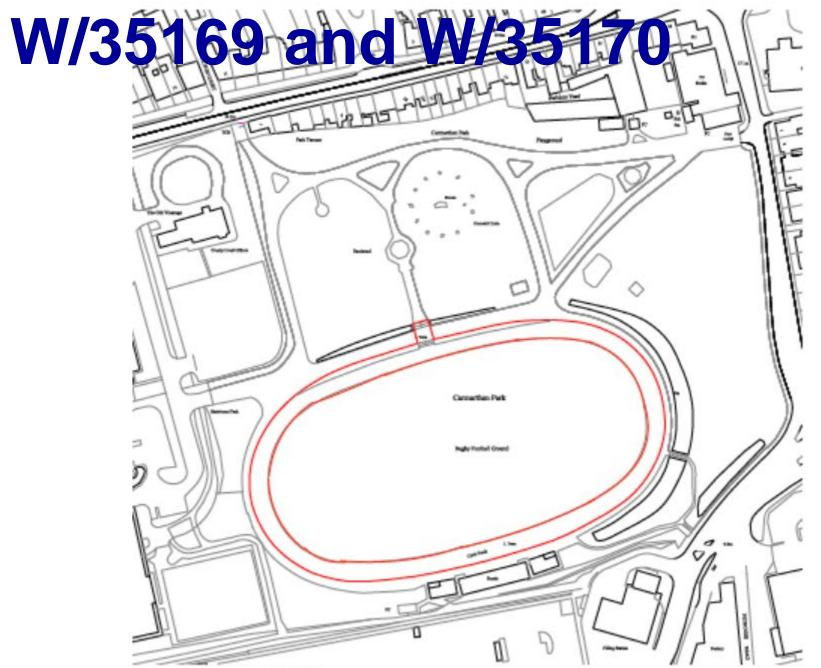






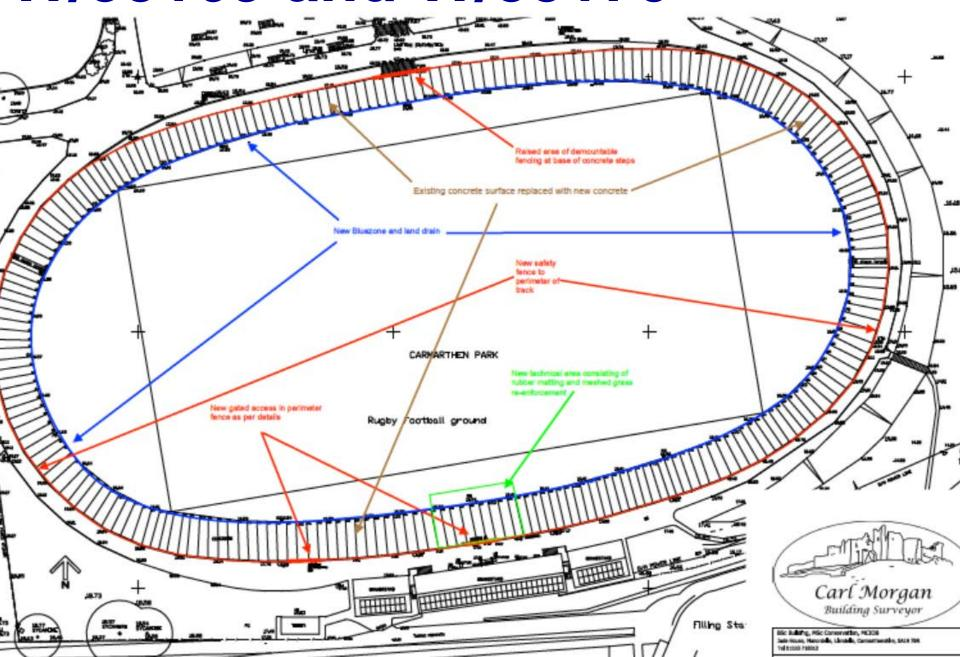





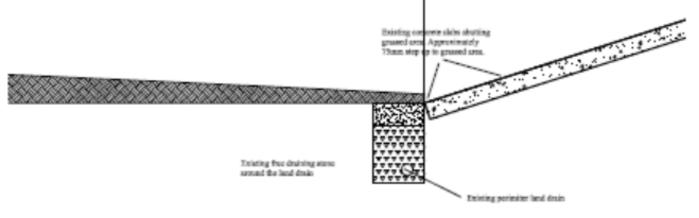


SCALE (1250)

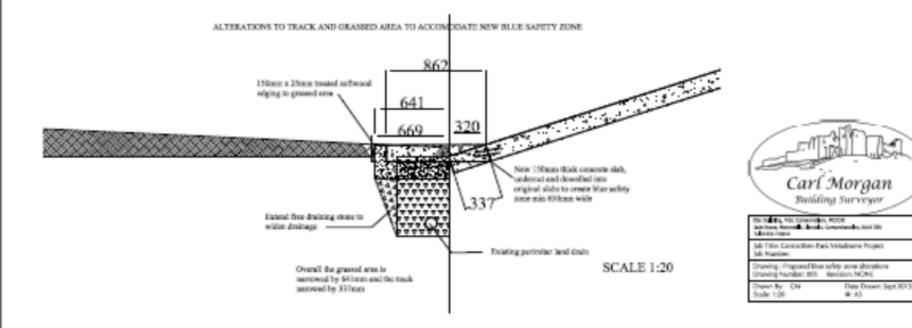
[©] Havefright y Coron a havefleu cronfa ddata 2016 Arcling Ordnans 100023377 © Crown copyright and database rights 2016 Ordnance Survey 100023377

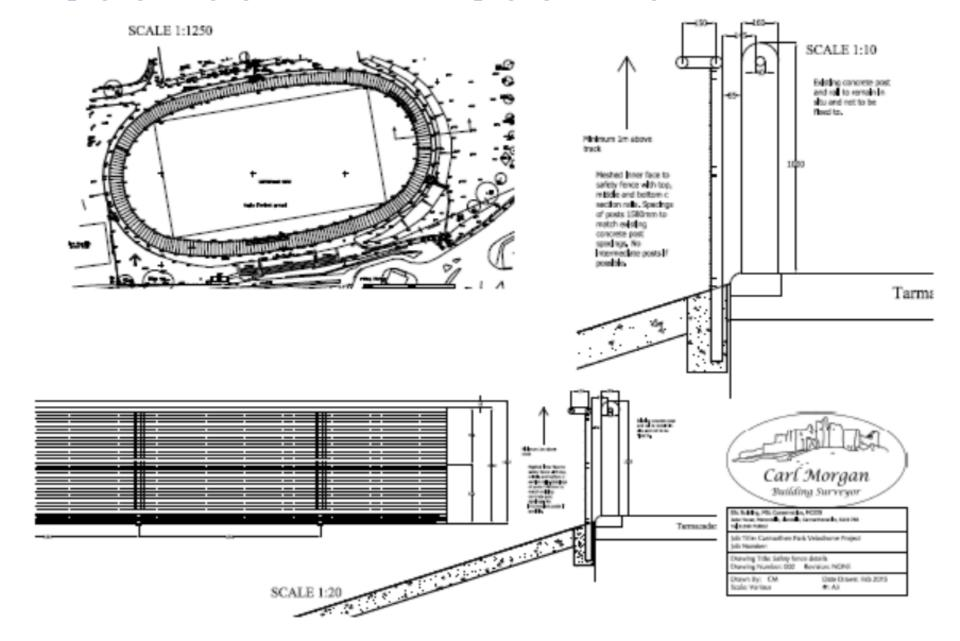


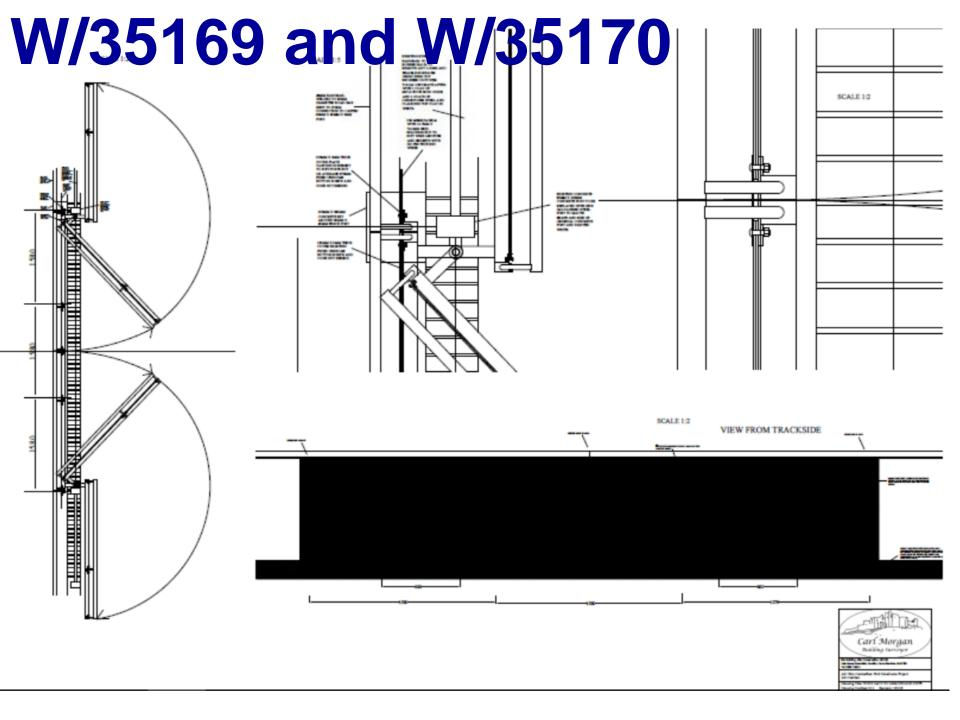




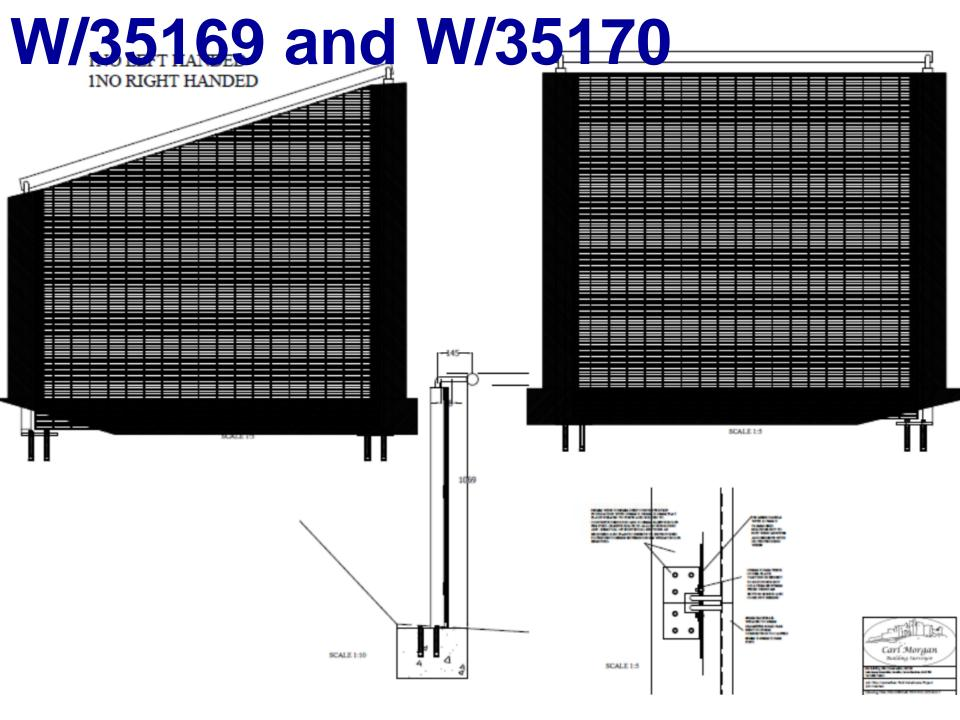
SCALE 1:20







W/35169 and W/35170 SCALE 15 SCALE 1:10 VIEW FROM OUTSIDE SCALE 1:5 SCALE 1:10 SCALE 15





W/35169 and W/35170 TITL . THE PARTY OF



















CEISIADAU YR ARGYMHELLIR EU BOD YN CAEL EU GWRTHOD

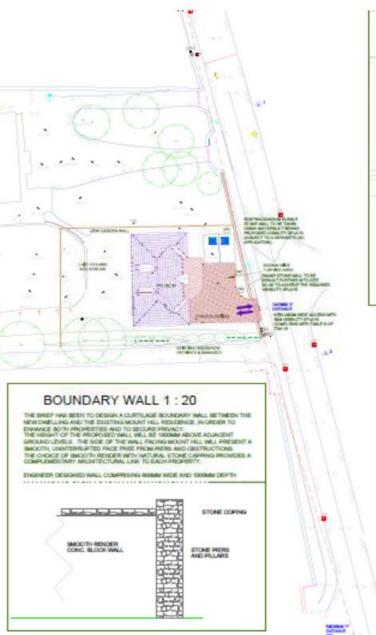
APPLICATIONS RECOMMENDED FOR REFUSAL




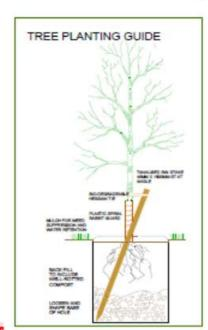
A Better Place...Environment













PROPOSED DWELLING

LAND PART OF MOUNT HILL, LLANGUNNOR, CARMARTHEN, 8A91 2JZ.

LOCATION, SITE LAYOUT AND TREE SURVEY

SCALE 1:200 1250 20 @ A1 STANDARD CONFLIGHTS -



United States Transmission and States States Transactions United to Commission of States and American States and Commission of Commission (Commission), and united Commission of Commission (Commission), and united Commission (Commission of Commission of Commission

